

# 2021 Monitoring Efforts

### **Maine Healthy Beaches**

Meagan Sims Program Coordinator Maine Healthy Beaches Program

#### MAINE DEPARTMENT OF ENVIRONMENTAL PROTECTION

Protecting Maine's Air, Land and Water

## **Program Participation**

## Management Entities: 30

## Beach Management Areas: 68



MAINE DEPARTMENT OF ENVIRONMENTAL PROTECTION

# Monitoring, Assessment & Notification <u>Casco Bay</u>

South Portland – 1 Willard Beach

Portland – 1

**East End Beach** 

Cumberland – 1

**Broad Cove Reserve** 

Falmouth – 2

Town Landing North & Town Landing South

Harpswell – 3

Mitchell Field, Stover's Point Preserve, Mackerel Cove



# Monitoring, Assessment & Notification <u>Casco Bay</u>

South Portland – 1

Willard Beach

Portland – 1

**East End Beach** 

Cumberland – 1

**Broad Cove Reserve** 

Falmouth – 2

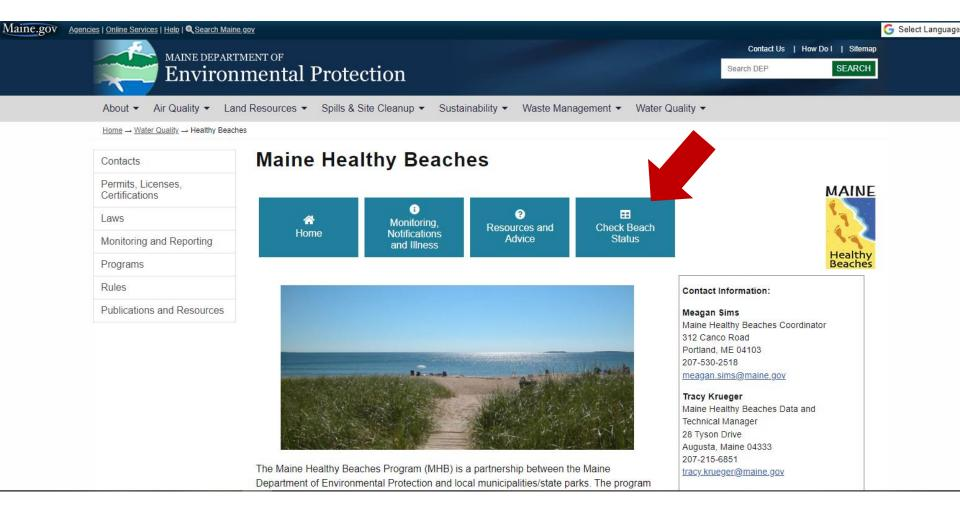
Town Landing North & Town Landing South

Harpswell – 3

Mitchell Field, Stover's Point Preserve, Mackerel Cove

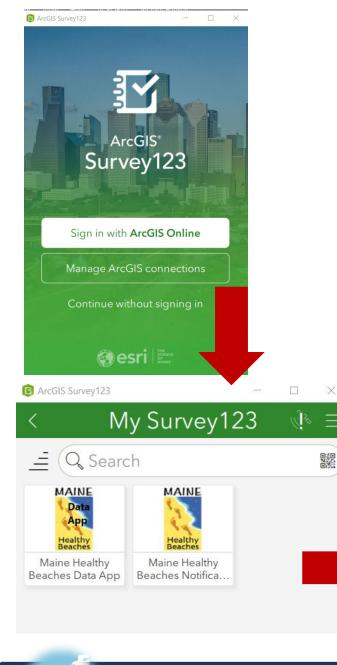


## **Public Notification**

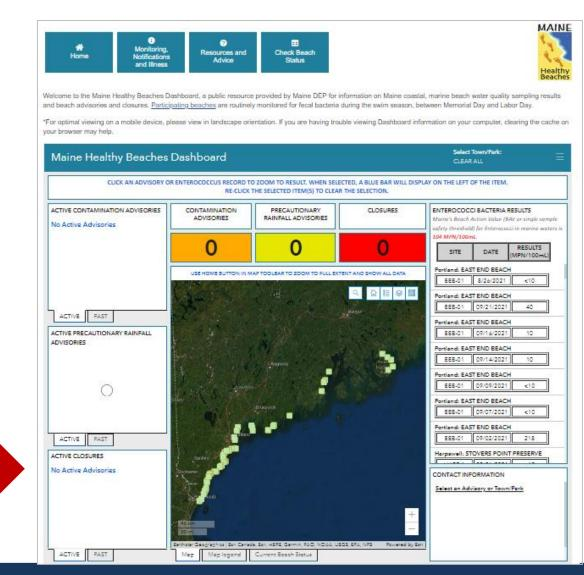


https://www.maine.gov/dep/water/beaches/index.html

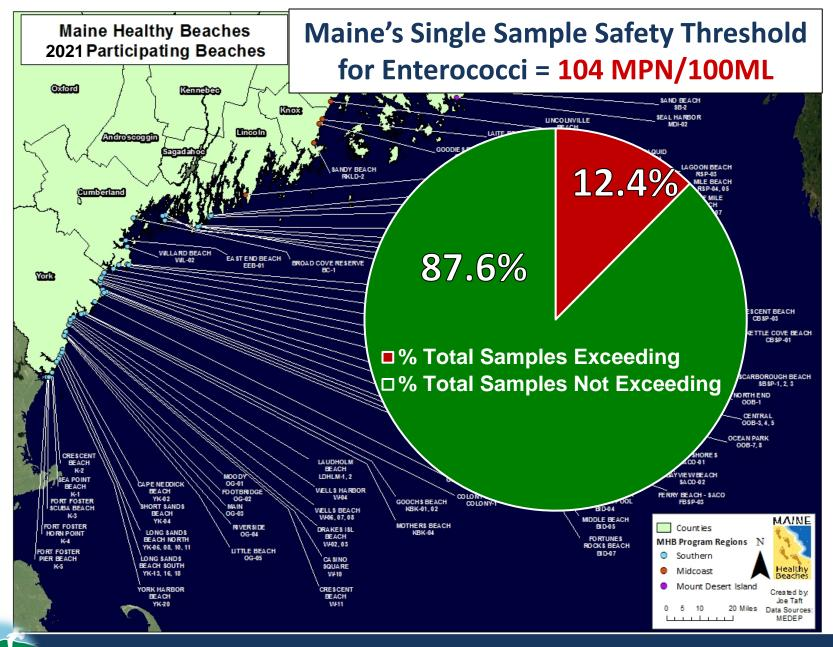
MAINE DEPARTMENT OF ENVIRONMENTAL PROTECTION



## **Program Dashboard**



MAINE DEPARTMENT OF ENVIRONMENTAL PROTECTION



MAINE DEPARTMENT OF ENVIRONMENTAL PROTECTION

## **Casco Bay – 8 Participating Beaches**

#### **Broad Cove Reserve**

0%

BC-1 (Broad Cove Reserve)

Town Landing North 0% Town Landing South 7.1%

> East End Beach 6.5%

CEEB-01 (East End Beach) Portland Willard Beach

Falmouth

25.9%

WIL-02 (Willard Beach)

HARP-2 (Mitchell Field Beach)

HARP-1 (Stover's Point Preserve)

Harpswell

<sup>C</sup>HARP-3 (Mackerel Cove)

Mitchell Field Beach 0% Stover's Point Preserve 0% Mackerel Cove 6.7%

Overall Program Exceedance Rate 12.4%

MAINE DEPARTMENT OF ENVIRONMENTAL PROTECTION

## 2021 vs 2020 Exceedances



MAINE DEPARTMENT OF ENVIRONMENTAL PROTECTION

# **Enhanced Monitoring**



MAINE DEPARTMENT OF ENVIRONMENTAL PROTECTION

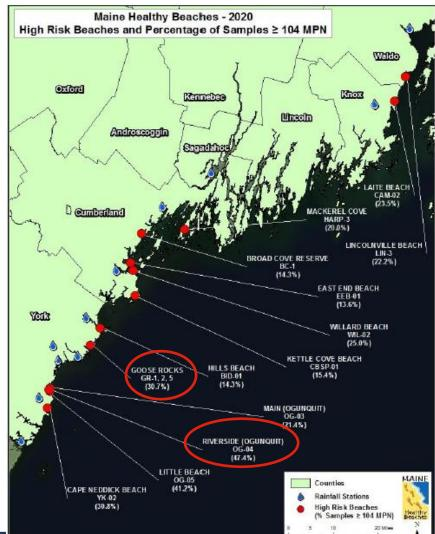
## Integrated Report Coastal Designated Beaches

## 65 beaches assessed

#### Category 5: 3 Beaches

Waters impaired or threatened for one or more designated uses by a pollutant(s), and a TMDL report is required.

- Goose Rocks Beach Little River (Kennebunkport)
- Goose Rocks Beach Batson River (Kennebunkport)
- Riverside Beach (Ogunquit)



MAINE DEPARTMENT OF ENVIRONMENTAL PROTECTION

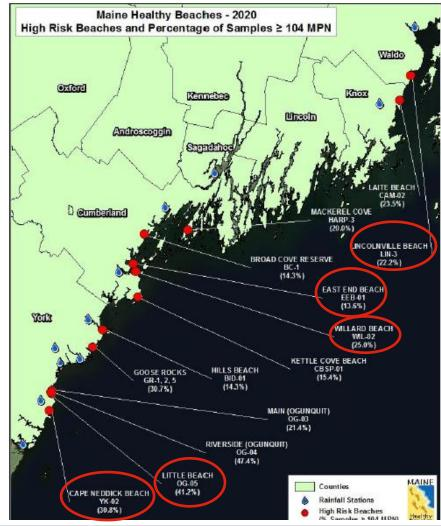
## Integrated Report Coastal Designated Beaches

## 65 beaches assessed

#### Category 3: 5 Beaches

Insufficient data & information to determine if designated uses are attained (presumption that one or more uses may be impaired).

- Cape Neddick (York)
- Little Beach (Ogunquit)
- Willard Beach (South Portland)
- East End Beach (Portland)
- Lincolnville Beach (Lincolnville)



MAINE DEPARTMENT OF ENVIRONMENTAL PROTECTION

# New Program Database & Public Interface

#### **2022 Monitoring Season**

 In-house developed dashboard and Survey 123 data collection apps

#### **2023 Monitoring Season**

(anticipated Spring 2023)

- Improved data access for public/partners
- Advisory notifications for public/partners via public interface





MAINE DEPARTMENT OF ENVIRONMENTAL PROTECTION



Contact:

Meagan Sims <u>meagan.sims@maine.gov</u> 207-530-2518

