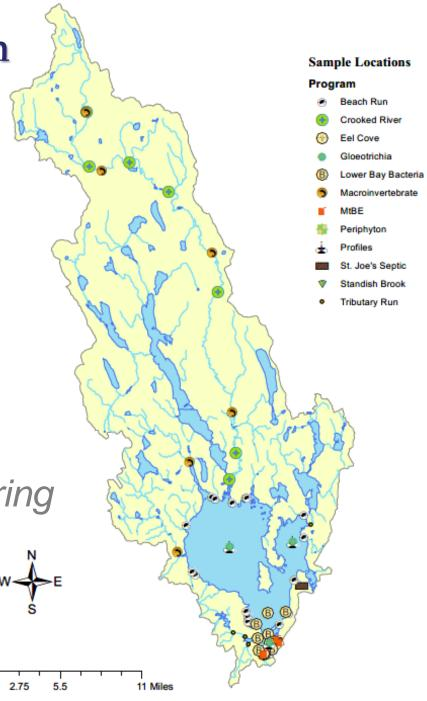


### Watershed Location & Water Service Area



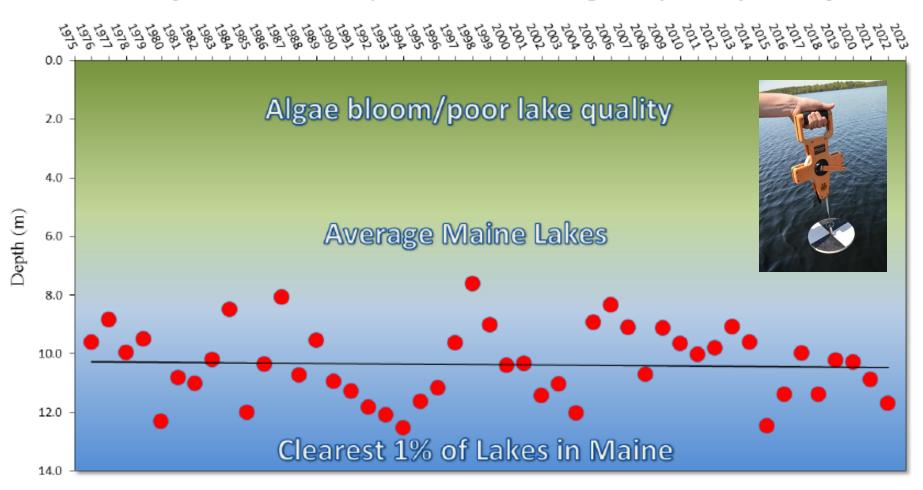
**PWD Monitoring Program** 

- Lake Profiles
- Monitoring Buoy
- Ice Out Dates
- Lower Bay Bacteria
- Biological Monitoring
- Tributary Sampling
- Crooked River Sampling
- Swimming Beach Monitoring
- Algae/Gloeotrichia
- MtBE



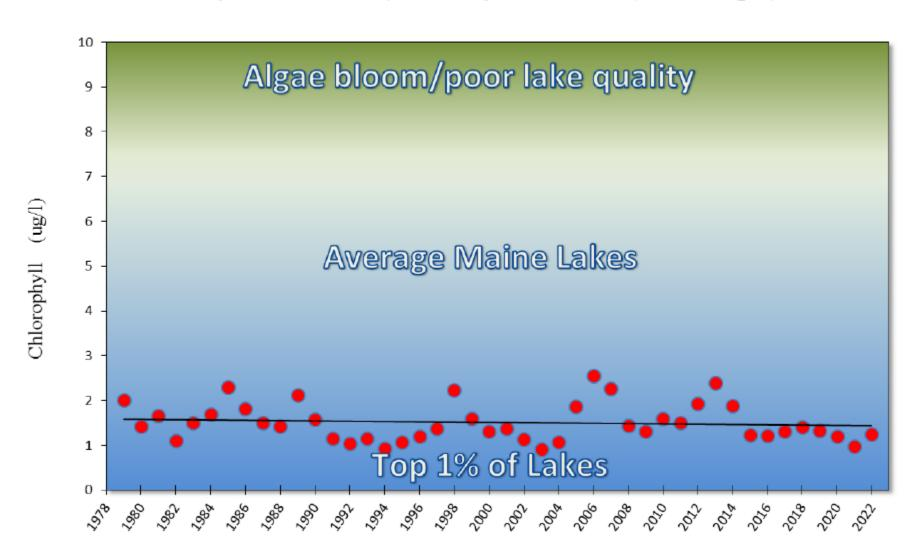
## Water Clarity

Sebago Lake Lower Bay Secchi Disk Transparency Yearly Average



# Chlorophyll Data

Sebago Lake Yearly Average Lower Bay Chlorophyll



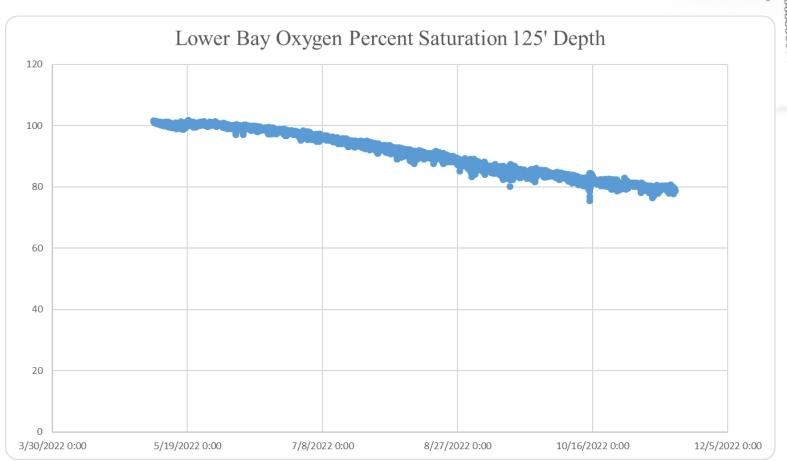
## Phosphorus Data

Sebago Lake Lower Bay Total Phosphorus



## Monitoring Buoy





#### Trends in Ice-Out Data

